

LOCATION MAP

DD DRAWING LIST

NO.	NAME
A 0.00	COVER + STATISTICS
A 0.40	OBC MATRIX
A 1.10	SURVEY
A 1.30	SITE PLAN
A 2.10	P1 FLOOR PLAN
A 2.11	LEVEL 1 PLAN
A 2.12	LEVEL 2 PLAN
A 2.13	LEVEL 3 PLAN
A 2.14	LEVEL 4 PLAN
A 2.15	MECH. P/H PLAN
A 2.16	ROOF PLAN
A 3.20	EAST (FRONT) ELEVATION
A 3.21	SOUTH (SIDE) ELEVATION
A 3.22	WEST (REAR) ELEVATION
A 3.23	NORTH (SIDE) ELEVATION
A 4.00	SECTION 1
A 4.01	SECTION 2
A 4.02	SECTION 3
A 4.03	SECTION 4 + 5
A 5.00	3D VIEWS
A 5.01	3D VIEWS
A 5.02	3D VIEWS
A 5.03	3D VIEWS
A 6.00	SUN/SHADOW STUDY
A 6.01	SUN/SHADOW STUDY
A 6.02	SUN/SHADOW STUDY
A 6.03	SUN/SHADOW STUDY

AMENITY AREAS						
LEVEL	AREA (m2)	AREA (ft2)				
LEVEL 1 (306.60)	170.61 m ²	1,836 ft				
Amenity - Indoor	170.61 m²	1,836 ft ²				
LEVEL 1 (306.60)	76.94 m²	828 ft ²				
Amenity - Outdoor	76.94 m ²	828 ft ²				
LEVEL 1 (306.60)	66.07 m ²	711 ft				
LEVEL 2	128.32 m ²	1,381 ft				
LEVEL 3	128.32 m ²	1,381 ft				
LEVEL 4	265.58 m ²	2,859 ft ²				
Amenity - Private Outdoor	588.30 m ²	6,332 ft				
TOTAL AMENITY	835.84 m²	8,997 ft [:]				

TOTAL FLOOR AREA (TFA/GCA) BREAKDOWN				
LEVEL	AREA (m2)	AREA (ft2)		
P1	1,115.08 m ²	12,003 ft ²		
EXCLUDED	1,115.08 m ²	12,003 ft ²		
P1	404.35 m ²	4,352 ft ²		
LEVEL 1 (306.60)	793.44 m²	8,540 ft ²		
LEVEL 2	887.00 m ²	9,548 ft²		
LEVEL 3	887.00 m ²	9,548 ft ²		
LEVEL 4	619.85 m²	6,672 ft ²		
MECH. P/H	98.00 m ²	1,055 ft²		
GFA	3,689.62 m ²	39,715 ft ²		
TOTAL FLOOR AREA	4,804.71 m²	51,717 ft ²		

GROSS FLOOR AREA (GFA) BREAKDOWN			
LEVEL	AREA (m2)	AREA (ft2)	
P1	404.35 m ²	4,352 ft ²	
LEVEL 1 (306.60)	793.44 m ²	8,540 ft ²	
LEVEL 2	887.00 m ²	9,548 ft ²	
LEVEL 3	887.00 m ²	9,548 ft ²	
LEVEL 4	619.85 m²	6,672 ft ²	
MECH. P/H	98.00 m²	1,055 ft ²	
TOTAL GFA	3,689.62 m ²	39,715 ft ²	

9,548 ft ²	INT. SIDE (SOUTH) SETBACK	3.50 m (MIN.)	2.50 m		
6,672 ft ² 1,055 ft ² 9,715 ft ²	STEP BACK ABOVE 2ND STOREY	N/A	(VARIES, REFER TO PLANS)		
	PARKING				
	RESIDENTS	20 SPACES = (1.25/UNIT)	21 SPACES = (1.31/UNIT)		
	VISITORS	4 SPACES = (0.25/UNIT)	4 SPACES = (0.25/UNIT)		
	TOTAL	24 SPACES = (1.50/UNIT)	25 SPACES = (1.56/UNIT)		
UNT	*BARRIER-FREE SPACES REQUIRED = 2 SPACES (IF 16	*BARRIER-FREE SPACES REQUIRED = 2 SPACES (IF 16-25 SPACES ARE REQUIRED)			
2	LOADING	0 SPACES	0 SPACES		
1 1 3 1 6	ARE MEASURED BETWEEN THE EXTERIOR FACES OF 1 FLOOR AREA = THE TOTAL HABITABLE FLOOR AREA W	' IR AREAS OF ALL THE STOREYS OF A BUILDING INCLUDING THE FLOOR A HE EXTERIOR WALLS OF THE BUILDING AT EACH FLOOR LEVEL BUT EXC ITHIN A BUILDING WHICH AREA IS MEASURED BETWEEN THE EXTERIOR F CLUDING ANY PRIVATE GARAGE, BREEZEWAY, PORCH, BALCONY, SUN R	LUDING PARKING AREAS WITHIN THE BUILDING. FACES OF THE EXTERIOR WALLS OR FROM THE		

FLOOR AREA = THE TOTAL HABITABLE FLOOR AREA WITHIN A BUILDING WHICH AREA IS MEASURED BETWEEN THE EXTERIOR FACES OF THE EXTERIOR WALLS OR FROM THE CENTRE LINE OF A COMMON OR PARTY WALL, BUT EXCLUDING ANY PRIVATE GARAGE, BREEZEWAY, PORCH, BALCONY, SUN ROOM, ATTIC, OR BASEMENT, EXCEPT THAT WHERE THE NATURAL TERRAIN PERMITS A WALKOUT BASEMENT, 25% OF THE FLOOR AREA OF THE WALKOUT BASEMENT SHALL BE INCLUDED IN THE CALCULATION OF FLOOR AREA.

113 Miranda Avenue Toronto, ON M6B 3W8 t/ 416 962 9670 f/ 416 962 9671 e/ info@caricarilee.com www.caricarilee.com

BANNER LANE CONDOS 24 BANNER LANE, KING CITY, ONTARIO DRAWING TITLE COVER + STATISTICS

PROJECT NAME

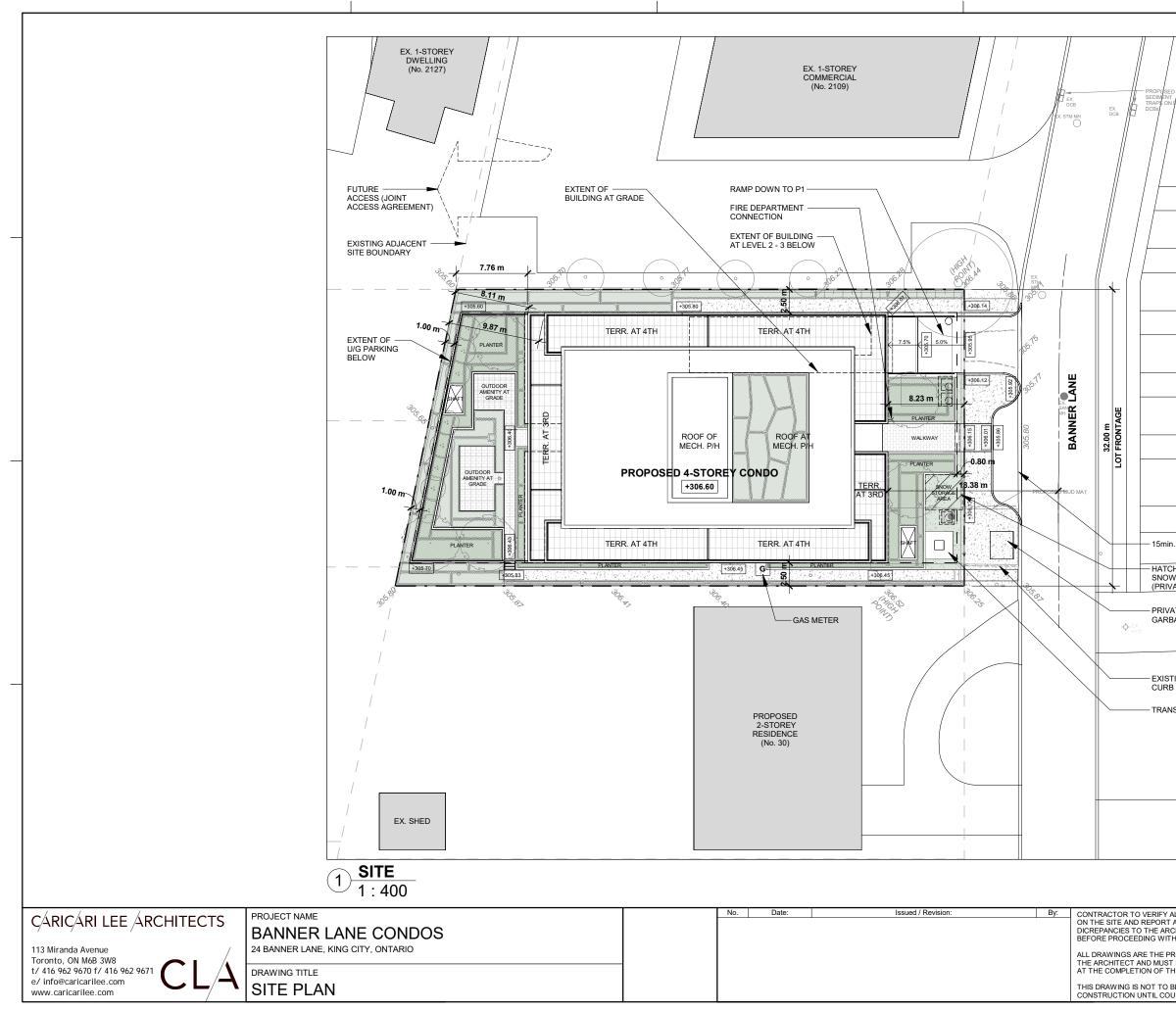
No.	Date:	Issued / Revision:	By:	CONTRACTOR TO VERIFY ALL I
				ON THE SITE AND REPORT ANY DICREPANCIES TO THE ARCHIT BEFORE PROCEEDING WITH TH
				ALL DRAWINGS ARE THE PROP THE ARCHITECT AND MUST BE AT THE COMPLETION OF THE V
				THIS DRAWING IS NOT TO BE U CONSTRUCTION UNTIL COUNT

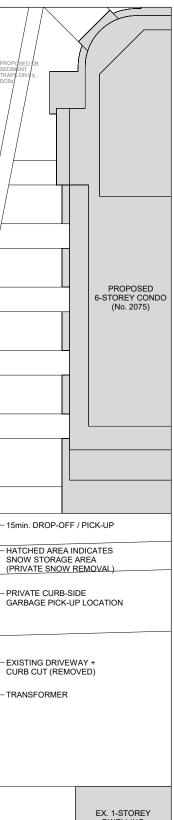
DDO IECT STATISTICS.

	REQUIRED / PERMITTED:	PROPOSED:
ZONING	R1C (EXISTING); R4 (PROPOSED)	R4
BUILDING TYPE	APARTMENT DWELLING	APARTMENT DWELLING
LOT AREA	1,000.00 m² (MIN.)	1,859.25 m² (0.1859 ha
LOT COVERAGE	650.73 m ² = 35.0% (MAX.)	1,057.72 m ² = 56.9%
PERVIOUS SURFACES		
FRONT YARD AREA		263.50 m ²
% OF FRONT YARD	52.70 m ² = 20.0% OF FRONT YARD (MIN.)	135.09 m ² = 51.2%
% OF TOTAL LOT	464.82 m ² = 25.0% OF TOTAL LOT (MIN.)	476.70 m ² = 25.6%
LOT FRONTAGE	24.00 m (MIN.)	32.00 m
TOTAL UNITS	N/A	16 UNITS
UNITS PER HECTARE (UPH)	N/A	86.07 UPF
FLOOR SPACE INDEX (FSI)	N/A	1.99
GROSS FLOOR AREA (GFA)	N/A	3,689.62 m
ESTABLISHED GRADE		305.97
BUILDING HEIGHT (m)	11.00 m (MAX.)	18.64 n
BUILDING HEIGHT (STOREYS)	N/A	4 STOREYS
FRONT (EAST) SETBACK	4.50 m (MIN.)	8.23 n
REAR (WEST) SETBACK	7.50 m (MIN.)	9.87 n
INT. SIDE (NORTH) SETBACK	3.50 m (MIN.)	2.50 n
INT. SIDE (SOUTH) SETBACK	3.50 m (MIN.)	2.50 n
STEP BACK ABOVE 2ND STOREY	N/A	(VARIES, REFER TO PLANS

UNIT TYPE BREAKDOWN			
NAME	COUNT		
3B	2		
LEVEL 1 (306.60)	2		
1B	1		
1B (B/F)	1		
2B	3		
2B (B/F)	1		
LEVEL 2	6		
1B	2		
2B	3		
2B (B/F)	1		
LEVEL 3	6		
3B+D	1		
3B+D (B/F)	1		
LEVEL 4	2		
TOTAL UNITS	16		

LL DIMENSIONS ANY	SCALE	1 : 128	NORTH:	DRAWING NO.	AM
HITECT I THE WORK.	PROJECT NO.	22018			37
OPERTY OF	DATE	JAN 2024		A 0 00	11:09:
E WORK.	DRAWN BY	AL		/ 0.00	5/2024
E USED FOR INTERSIGNED.	CHECKED BY	MNG			2/15/2

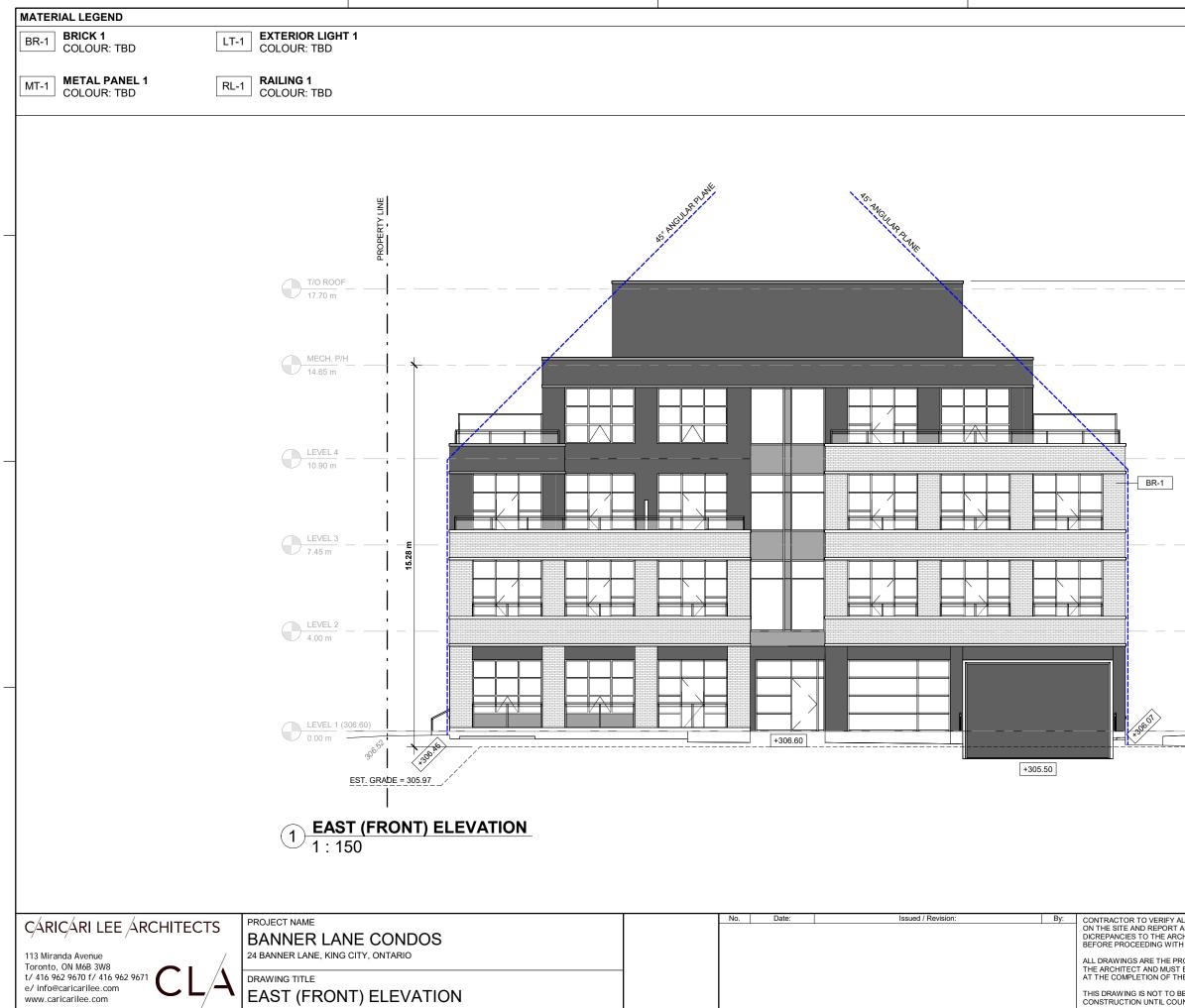




EX. 1-STOREY
DWELLING
(No. 31)


ALL DIMENSIONS	SCALE	1 : 400	NORTH:	DRAWING NO.	M
CHITECT TH THE WORK.	PROJECT NO.	22018			0.30 A
PROPERTY OF	DATE	JAN 2024		A 1 30	11.00
HE WORK.	DRAWN BY	MNG		/ 1.00	1004
BE USED FOR OUNTERSIGNED.	CHECKED BY	CLA			21451

2/15/2024 11:09:39 AI




www.caricarilee.com

THIS DRAWING IS NOT TO BE
CONSTRUCTION UNTIL COUNT

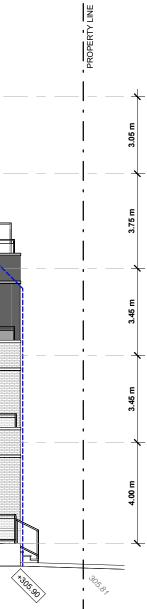


ALL DIMENSIONS ANY	SCALE	As indicated	NORTH:	NORTH: DRAWIN	DRAWING NO.	٨M
CHITECT TH THE WORK.	PROJECT NO.	22018			Ŀ.	
ROPERTY OF	DATE	JAN 2024		A 3 20	11.00	
HE WORK.	DRAWN BY	AL		/ 0.20	004	
BE USED FOR UNTERSIGNED.	CHECKED BY	MNG			211512	




ALL DIMENSIONS ANY	SCALE	As indicated	NORTH:	DRAWING NO.	
CHITECT H THE WORK.	PROJECT NO.	22018			0
ROPERTY OF	DATE	JAN 2024		A 3 21	14.00
HE WORK.	DRAWN BY	MNG		/ . 0.2 1	100
BE USED FOR UNTERSIGNED.	CHECKED BY	CLA			1 1 1 0





SCALE	As indicated	NORTH:	DRAWING NO.	ΔM
PROJECT NO.	22018			44
DATE	JAN 2024		A 3 22	11.00
DRAWN BY	MNG		/	5/2024
CHECKED BY	CLA			211513
	PROJECT NO. DATE DRAWN BY	PROJECT NO. 22018 DATE JAN 2024 DRAWN BY MNG	PROJECT NO. 22018 DATE JAN 2024 DRAWN BY MNG	PROJECT NO. 22018 DATE JAN 2024 DRAWN BY MNG



ALL DIMENSIONS ANY	SCALE	As indicated	NORTH:	NORTH: DRAWING NO	DRAWING NO.	AM
CHITECT TH THE WORK.	PROJECT NO.	22018			55	
ROPERTY OF F BE RETURNED HE WORK.	DATE	JAN 2024		A 3 23	11:09:	
	DRAWN BY	MNG		/ . 0.20	5/2024	
BE USED FOR UNTERSIGNED.	CHECKED BY	CLA			2/15/2	